### AGENDA DAYTON PLANNING COMMISSION



#### DATE: THURSDAY, NOVEMBER 9, 2023

TIME: 6:30 PM

# PLACE: DAYTON CITY HALL ANNEX - 408 FERRY STREET, DAYTON, OREGON VIRTUAL: ZOOM MEETING - ORS 192.670/HB 2560

You may join the Planning Commission Meeting online via Zoom at: <u>https://us06web.zoom.us/j/82659884471</u>

Dayton - Rich in History . . . Envisioning Our Future

#### ITEM DESCRIPTION

<u> PAGE #</u>

- A. CALL TO ORDER
- B. APPROVAL OF ORDER OF AGENDA
- C. APPEARANCE OF INTERESTED CITIZENS
  - The public is strongly encouraged to relay concerns and comments to the Commission in one of the following ways:
  - Email at any time up to 5 pm the day of the meeting to <u>rvargas@daytonoregon.gov</u>. The Chair will read the comments emailed to the Planning Coordinator.
  - Appear in person If you would like to speak during public comment, please sign-up on the sign-in sheet located on the table when you enter the City Hall Annex.
  - Appear by Telephone only please sign up prior to the meeting by emailing the Planning Coordinator at <u>rvargas@daytonoregon.gov</u> the chat function is not available when calling by phone into Zoom
  - Appear Virtually via Zoom once in the meeting send a chat directly to the Planning Coordinator Rocio Vargas, use the raise hand feature in Zoom to request to speak during public comment, you must give the Planning Coordinator your First and Last Name, Address and Contact Information (email or phone number) before you are allowed to speak.

When it is your turn, the Chair will announce your name and unmute your mic.

#### D. PUBLIC HEARING

508 4 <sup>Th</sup> Street - HIST-2023-01 Demolition Request - Staff Report	1 – 2
Exhibit A: Application for Demolition Request	3 - 25
Exhibit B: Dayton Historic Preservation Committee Recommendation	27
Exhibit C: Dayton Historic Resource Inventory	29 - 36

#### E. OTHER BUSINESS

#### F. ADJOURN

Posted: November 2, 2023

By: Rocio Vargas, City Recorder/Planning Coordinator

**Meeting Accessibility Services and Americans with Disabilities Act (ADA) Notice:** City Hall Annex is accessible to persons with disabilities. A request for an interpreter for the hearing impaired or for other accommodations for persons with disabilities should be made at least 48 hours before the meeting to the Planning Coordinator 503-864-2221 ext. 517 or <u>rvargas@daytonoregon.gov</u>. Page 1 of 2

#### NEXT MEETING DATES

Planning Commission Meeting Thursday, December 14, 2023 Virtually via Zoom and in Person; City Hall Annex, 408 Ferry Street, Dayton, Oregon

Meeting Accessibility Services and Americans with Disabilities Act (ADA) Notice: City Hall Annex is accessible to persons with disabilities. A request for an interpreter for the hearing impaired or for other accommodations for persons with disabilities should be made at least 48 hours before the meeting to the Planning Coordinator 503-864-2221 or <a href="mailto:myork@ci.dayton.or.us">myork@ci.dayton.or.us</a>. Page 2 of 2



# City of Dayton

PO Box 339 416 Ferry St Dayton, OR 97114 Phone: 503-864-2221 Fax: 503-864-2956 cityofdayton@ci.dayton.or.us www.ci.dayton.or.us

#### **STAFF REPORT**

HIST 2023-03

Hearing Date:	November 9, 2023		
File:	File No. HIST 2023-03		
Applicant:	Dayton Properties, LLC/ Twin Towers, LLC		
Request:	Removal of the "Dayton Common School" located at 508 4 <sup>th</sup> Street in Dayton's Commercial Residential (CR) zoning district and Historical Property Overlay Zone (HPO)		
Criteria:	Dayton Land Use and Development Code, Section 7.2.112.06.E		
Procedure:	Type II - Land Use and Development Code, Section 7.3.202.02 and 7.2.112.06		
Attachments:	Exhibit A: Application Materials		
	Exhibit B: Historic Preservation Committee Recommendation		
	Exhibit C: Dayton Historic Resource Inventory Listing		

#### I. PROCESS

Applications for historic demolition follow a Type II procedure involving a quasi-judicial review by the Planning Commission with the Historic Preservation Commission (HPC) functioning as an advisory body. Per the review process outlined under DLUDC 7.2.112.06, applications undergo initial review by the HPC, which provides a recommendation to the Planning Commission. The Planning Commission then issues a final decision following a public hearing, with appeals heard by City Council.

#### II. BACKGROUND

On September 13, 2023, the Historic Preservation Committee met to consider HIST 2023-03, a request by Dayton Properties, LLC/Twin Towers, LLC to remove the building known as the Dayton Common School located at 508 4th St in Dayton. As documented on the applicant's site plan and in Exhibit C, the resource is listed on the National Register of Historic Places. HPC reviewed the application materials that included explanations of the condition of the property and photographs of the inside and outside of the building. The HPC agreed that the structure has deteriorated so significantly that it might not be possible to move or repair. Further, the HPC expressed concern the structure as it stands now is a potential safety hazard. For these reasons, the HPC recommends that the Planning Commission approve application HIST 2023-03.

The criteria for approving the application under are included in Section III below.

#### **III. APPROVAL CRITERIA**

#### 7.2.112.06 Demolition and Moving

7.2.112.06.E. Decision Criteria. To approve an application to move or demolish a Designated Landmark, the Planning Commission must find one of the following criteria are met:

- 1. No prudent and feasible alternative exists, or
- 2. The Designated Landmark is deteriorated beyond repair, or
- 3. The value to the community of the proposed use of the property outweighs the value of retaining the Designated Landmark.

**Finding**: The applicant's written materials state that the structure has deteriorated beyond repair. In support of the request, the applicant submitted several photos documenting the state of the structure as well as a letter from R&H Construction, Co. indicating that the structure is beyond repair. The supporting materials are substantially directed in support of Criterion 2 above. Only one of Criterion 1, 2, or 3 needs to be met to support approval. Because the approval criterion relates to whether or not the property can be repaired, staff recognize the expertise of R&H Construction in their determination that the structure is not repairable. Staff finds the criterion for demolition is satisfied.

#### **IV. PLANNING COMMISSION ACTION**

Based upon the findings in the staff report, staff recommends the Planning Commission adopt the findings in the staff report and <u>approve</u> HIST 2023-03. Sample motions are:

A. Adopt the findings in the staff report and approve the historic demolition as presented; or

B. Amend the findings in the staff report, clearly stating revisions/comments/additions, and approve the historic demolition with revisions; or

C. Recommend denial of the historic demolition, clearly stating the criteria that are not being met, and basis for denial of the application; or

D. Continue the meeting, to a time and date certain, and state clearly the information needed to take final action on the application.



For City of Dayton Use:

#### Planning Department



### Historic Property Request for Change Application

416 Ferry St - PO Box 339 Dayton OR 97114 Ph # (503) 864-2221 Fax # (503) 864-2956 www.cixlayton.or.us cityofdayton@ci.dayton.or.us

Date Application Rece	eived: 09/06/2023	Received By: C Park	(	File Numb	ber: HIST	2023-03
Public Hearing Date: /	Application	Fee Amount: \$10	0.00	C	Deposit Amoun	t:
Completed Date:			Application A	Approval Dat	e:	
TYPE OF ACTION REG	QUESTED:	χ Demolitio	on Repairs/	Restorations	Other	
Addition of	Designation Q Re	moval of Designation	Q Hew Const	truction	Alteration	<b>Q</b> Relocation
Site Address: 508	4th St. Dayton, OF	R 97114				
Dame of Applicant:	Dayton Properties,	LLC (Single Mem	per LLC Owned	d by Twin To	owers, LLC)	
Mailing Address: 740	1 SW Washo Ct. S	Suite 200	City: Tualatir	า	ST: OR	Zip: 97062
Telephone number:	971-241-2076		Cell number:	same		
Email Address: kell	lyjhaverkate@gma	ail.com				
Applicant Signature: L	N. Kandly			C	Date: 08/31/2	023
Property Owner (If diff	erent from Applicant)					
Address:			City:		ST:	Zip:
	C	onsultants (plea	ase list all tha	t apply)		
	Planning	Engineering		irveyor	X Othe	r
name: Nathan Coop	orider		Physical Address	s: 6911 SW	/ 53rd Ave.	
Firm: Nathan Cooprider, Architect City: ST Zip						
Mailing Address; 6911 SW 53rd St. Telephone #: 503-729-2859						
City: Portland	ST:OR	Zip: 97219	Cell Phone #:			
Email Address; nathai	n@nathancoopride	er.com				
	Planning	Engineering	Su	irveyor	X Othe	r
name: Kate Giraud,	Project Manager		Physical Address	<sup>s:</sup> 2019 NW	Wilson St.	
Firm: R & H Constru	uction		City: Portland		ST OR	Zip <b>97209</b>
Mailing Address:			Telephone #: 5	03-228-717	77	
City:	ST:	Zip:	Cell Phone #: 5	03-915-806	68	
Email Address: kgiraud@rhconst.com						
For Office Use						
Fee:	Deposit:	Amount Paid <u>:</u>		Date Paid:	Receipt #	
Approved by:	City Manager City Council	Q City Planner Historic Preservatio		blic Works Dire	ector Fire Marshall	_ City Engineer
Applicant notification Date: Comments:						
Additional Services Amo	unt Billed:	Paid:		Planner		
Engineer		Staff Time			Other	

Historic Property Request for Change Application

Revised 05/08/17

Provide a written description/explanation of the proposed relocation or demolition: Twin Towers, LLC requests demolition and removal of the historic structure at 508 4th St. Dayton Please see attached explaination.

Provide a site plan indicating the location of structures on the subject property: \_\_\_\_\_See attached site plan

Provide statements indicating the intended re-use of the subject property: \_\_\_\_\_The immediate benefit with be to create a vacant site. Twin Towers, LLC has engaged in some development planning for this site that could include multi-family housing and/or residential commercial live-work units. This future development will not happen immediately and will be somewhat determined by the need exhibited for downtown Dayton.

Provide any other information necessary to address the approval criteria: \_\_\_\_\_See attached report from R & H Construction regarding condition of structure.

Twin Towers, LLC Kelly Haverkate, Representative 7401 SW Washo Ct, Suite 200 Tualatin, OR 97062 971-241-2076 kellyjhaverkate@gmail.com

City of Dayton Demolition Permit Application PO Box 339 Dayton, OR 97114

August 30, 2023

RE: Demolition request 508 4<sup>th</sup> St Dayton Tax lot # 00800 Tax Account # R4317DD Property Description: Lot 246 & PT LT 247 in Dayton, Town of

**Project Explanation** 

Demolition and removal of the "Dayton Common School" proves necessary for general safety reasons and to allow for a more feasible economic re-development of the property. What began as a schoolhouse has been added on to multiple times and used as a residence for over a century. It is no longer in its original form and the photos reflect the lack of integrity in the structure due to the additions. It deteriorated to the point that it is not structurally sound and is a serious hazard to anyone who comes near it. (There is evidence of people being in the building in spite of the 6ft fencing surrounding the structure). In this dilapidated state any reuse of this structure would require almost complete deconstruction and reconstruction. It would also need to move to a different location on the property to maximize the usability of the site. If "rehabilitated", the re-built structure would contain mostly new materials and be virtually a new structure, on a new site.

In the short term, this demolition would allow for a safer and more aesthetically pleasing downtown block. We feel that it is more economically and practically feasible to thoughtfully design and build new structures on this property that would complement, and in no way detract from, the historic nature of Downtown Dayton.



September 5, 2023

Twin Towers, LLC 7401 SW Washo Court, Suite 200 Tualatin, OR 97062

RE: 508 4<sup>th</sup> Street Structure

Dear Twin Towers,

R&H entered the building on the 508 4<sup>th</sup> Street property in Dayton, OR on September 1<sup>st</sup> to assess the condition of the structure. Upon entry, there is evidence of extensive water intrusion and mold found at the openings and nearly all walls. There are visible signs that the foundation has settled, which has resulted in cracking in the walls and significant sloping of the floors throughout the building. The roof structure has pronounced sagging and apparent decay of primary structural elements.

After inspection, R&H considers the building to be in a poor and unsafe condition. There is severe deterioration throughout the structure that is beyond the point of repair or restoration.

Sincerely,

R&H Construction Co.

Kate Giraud Project Manager

encl: Photographs taken 09/01/23.


cc: Steve Scott, Vice President, McMinnville Properties Wayne Marschall, President, The Stoller Group Adam Petersen, Project Executive, R&H

RHCONST.COM







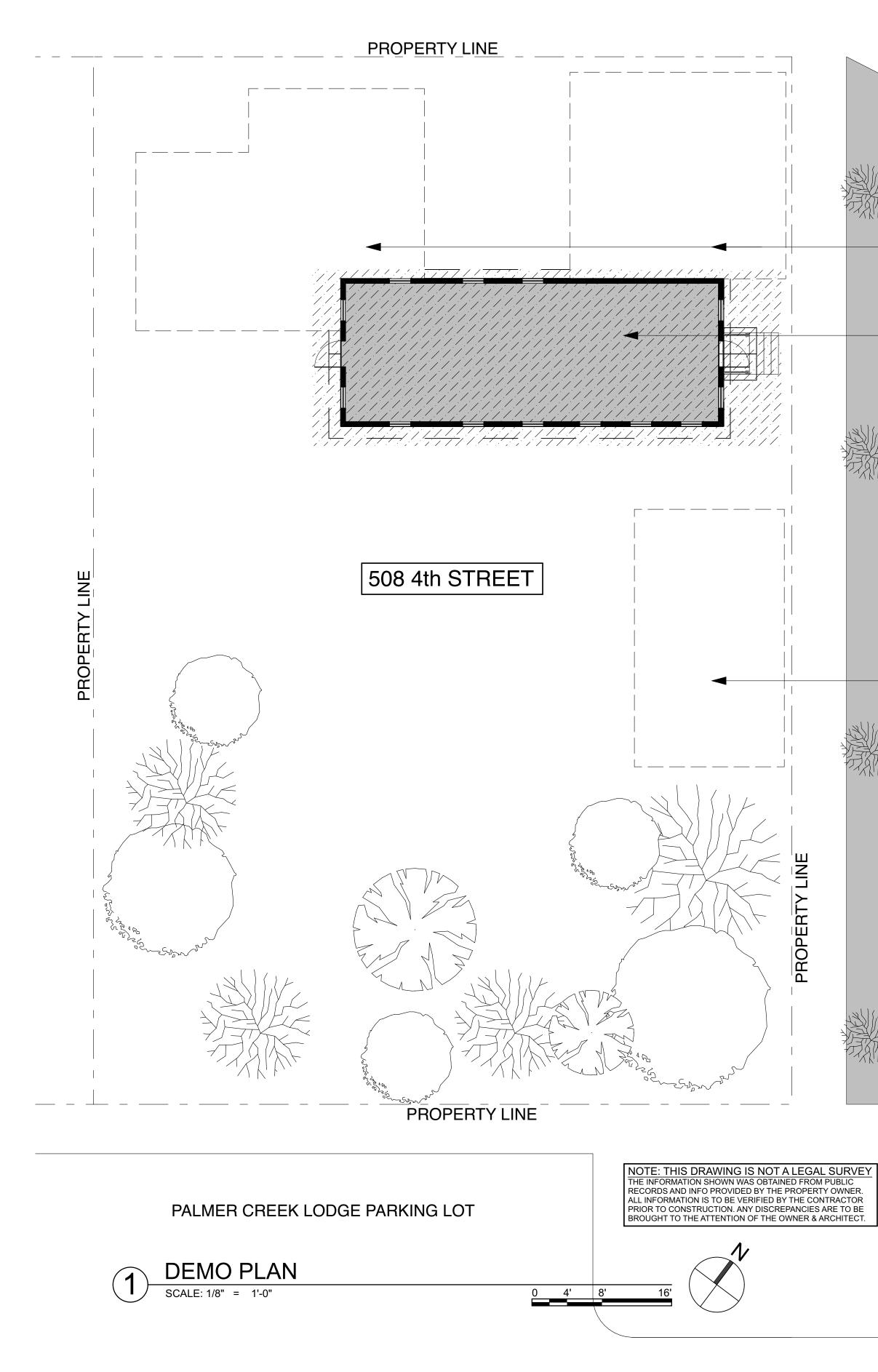








# COMMERCE STREET (ALLEY)





**FRONT VIEW** 

Ш

Ш

່ ເ

Т

### SINGLE STORY STRUCTURES (removed in previous demo)

### SINGLE STORY BUILDING TO BE DEMO'D

-CONTRACTOR TO FOLLOW ALL CODE AND **BEST MANAGEMENT PRACTICE IN DEMO** AND DISPOSAL.

### SINGLE STORY STRUCTURES (removed in previous demo)

#### **PROJECT DESCRIPTION:**

Demo of existing building on site. NOTE: Contractor to provide additional information to City as required.

#### **GENERAL NOTES:**

Site information concerning existing conditions are suitable for preparation of the Drawings and given for convenience to the Contractor. Owner and Architect do not guarantee accuracy of such information. It is the responsibility of the Contractor to inform himself and the necessary officials as to the conditions affecting the Work. The Work shall conform to all applicable building codes.

Contractor shall verify all dimensions and field conditions before proceeding and notify Architect of any discrepancies. Contractor shall provide adequate bracing and shoring as necessary until permanent supports and stiffeners are installed. Contractor shall notify the Architect and Owner of proposed field changes prior to construction of modification. Contractor will notify the Owner, Architect, Engineer, and the local building official at critical construction milestones established by the local municipality in order to obtain necessary approvals prior to commencement of work.

The Architect and Engineers have not been retained or compensated to provide design and/or construction review services related to the contractor's safety precautions or to means, methods, techniques, sequences or procedures for the contractor to perform his/ her work. The undertaking of periodic site visits by the Architect or Engineer shall not be construed as supervision of actual construction nor make either responsible for providing a safe place for the performance of work by the Contractor or the Contractor's employees or employees of suppliers or subcontractors, or for access, visits, use, work, travel, or occupance by any person. Contractor shall take all reasonable precautions for the safety of, and shall provide all reasonable protection to prevent damage, injury or loss to:

1. Employees and all other affected persons.

2. All work, materials, and equipment. Other property at the site or adjacent thereto.

# DAYTON

ASSESSOR MAP NU PLAT NAME: \_\_Orig: PROPERTY ADDRES CURRENT OWNER:

**ORIGINAL OWNER:** ARCHITECT/BUILDEF STYLE OF ARCHITEC HISTORIC NAME:\_Da

CURRENT NAME: Ge CONDITION: \_\_\_\_\_

PHOTOGRAPH ROLL **RESOURCE NUMBER** 

SITE DESCRIPTION:

The former Dayton Common School is on the northwest side of Fourth Street, near the corner of Fourth and Alder Streets. It is in a residential area which is imediately adjacent to commercial properties to the west. The Dayton Elementary School is to the south of the former Common School, across Lippincott's Gulch.

Less than one acre.

10/494140/5007120

#### ARCHITECTURAL DESCRIPTION:

The Dayton Common School is a one story building and rectangular in plan. It has a stucco covered brick foundation, and is sided with clapboards. It has a gable roof with boxed eaves and wide eaveboards. The original windows, extant on the side facades of the building, are six over six double hung sash. The modified windows in the front of the house are large, single, fixed panes. The front porch, which has been altered, has a gable roof, square, solid posts and a simple railing. A rear addition to the building appears to be original or very early. A later small shed extension projects from the rear of the addition. The old school measures 20' X 46', excluding the additions.

HISTORICAL DESCRIPTION:

After 1875, the schoolhouse was fitted up as a residence. It is not known who first resided there; but it is assumed that in about 1887, John Mauts and his family took up residency in the former schoolhouse. Mauts, who was of German heritage and had been born in 1836, was a blacksmith. In 1887, he entered into partnership with Benjamin Morse (Resource #18) and operated a blacksmith shop and carriage factory. After Morse's death in about 1892, Mauts briefly joined forces with Carter and worked on the construction of a tug wheel for the steamboat "Toledo". Mauts died in 1906 and it is surmised that Catherine, his wife, left Dayton soon afterwards as she is not listed in the 1910 census records. Both John and Catherine Mauts are buried in the Brookside Cemetery.

SIGNIFICANCE:

This building was originally constructed as the first school in Dayton, that served the children of the early settlers of the area. Criterion a.

SOURCES:

## Society, 1976, p.19.



**ADDRESS**: 508 4th St, Dayton Oregon 97114 Zoning: "C"

#### **OWNER:**

Dayton Properties, LLC Wayne Marschall 7401 SW Washo Ct. Suite 200 Tualatin, OR 97062 503-612-1400 Portland, OR 97209 Wayne.Marschall@thestollergroup.com

HISTORIC	RESOURCE	INVENTORY
----------	----------	-----------

MBER:	TAX LOT NUMBER:800
inal Town of Dayton	LOT: <u>246 and Part of</u> BLOCK: <u>NA</u> 247
S:504 Fourth Street	247
Sam Genduza	
P.O. Box 432, Dayton,	OR
Unknown	Contributing: 1
R: Unknown	· · · · · · · · · · · · · · · · · · ·
CTURE: <u>Classic Revival (Verna</u>	acular ) YEAR BUILT: <u>c.</u> 1850
yton Common School	HISTORIC USE: Schoolhouse
nduza Residence	CURRENT USE:Residence
Good-Fair	ALTERATIONS:Moderate
FRAME: _3-25	
R:30	Rees
	THEME: Exploration & Settlement

The former Dayton Common School was constructed before 1860 and was the first elementary school in Dayton. The building was used as a school from the 1850's until 1875, when a new building was completed. G.W. Elmore is listed in the 1860 census records as the common school teacher. In 1876, a new schoolhouse was constructed on the block bounded by Third and Fourth, Oak and Church Streets. This was the site of subsequent Dayton school buildings until the present high school was constructed at Eighth and Ferry in 1935 and the elementary school at Fifth and Ferry in 1951.

.Gemetery Survey, Brookside, Dayton, Oregon.

.Dayton Centennial 1880-1980, Edit. June Bienz, 1980 p.24,25; p.17 photo.

.Old Yamhill, The Early History of its Towns and Cities, Yamhill County Historical

.United States Census, Yamhill County, Dayton, 1900.

.City of Dayton, 1905, annotated map, Bingham Gabriel.

. Sanborn Fire Insurance Map, Dayton, Oregon, 1893, Sheet #2; 1912, Sheet #3.

S

. Dayton Herald, May 11, 1894, p.1, col.1.

26 24 10 500 400 100 251 252 253 255 = 600 700 800 250 249 248 246 100

> CONTRACTOR: Lawson Corp. Excavation Mike Lawson, CCB# 216882 11599 NE Finn Hill Loop Carlton, OR 97111 phone: 928-852-0035 email: mike@lawson-corp.com



 $\bigcirc$ Σ NO ш ( ) Ŷ  $\bigcirc$ NC M ဟ 4  $\odot$  $\mathbf{O}$ S



503-729-2859 nathan@nathancooprider.com 6911 SW 53rd Portland OR 97219



DEMO PLAN

email: nathan@nathancooprider.com CONTRACTOR: R & H Construction Kate Giraud, Project Manager 2019 NW Wilson St.

Nathan Cooprider, Architect

**ARCHITECT:** 

6911 SW 53rd Ave

Portland, OR 97219

phone: 503-729-2859





#### Page 17



After recording return to: Dayton Properties, LLC 2121 Front Street Salem, OR 97301

Until a change is requested all tax statements shall be sent to the following address: Dayton Properties, LLC 2121 Front Street Salem, OR 97301

File No.: 1031-3244429 (MWG) Date: May 17, 2019

THIS SPACE RESERVED FOR RECORDER'S USE	
· ·	
·	
··· ···	
Yamhill County Official Records 2019074	99
DMR-DDMR Stn=2 MILLSA 06/12/2019 03:57:00	PM
	1.00
I, Brian Van Bergen, County Clerk for Yamhill County, Oregon, cert that the instrument identified herein was recorded in the Clerk	ify
Brian Van Bergen - County Clerk	

#### STATUTORY WARRANTY DEED

**Cheryle E. Klass Gendusa**, Grantor, conveys and warrants to **Dayton Properties**, **LLC**, Grantee, the following described real property free of liens and encumbrances, except as specifically set forth herein:

**LEGAL DESCRIPTION:** Real property in the County of Yamhill, State of Oregon, described as follows:

### Lot 246 and the Northeast One-Third of Lot 247 (20 feet wide on Alder and 120 feet deep to alley), ORIGINAL TOWN OF DAYTON, in Yamhill County, Oregon.

#### Subject to:

Covenants, conditions, restrictions and/or easements, if any, affecting title, which may appear in the public record, including those shown on any recorded plat or survey.

The true consideration for this conveyance is **\$zero. However, the actual consideration consists of other value given or promised which is the whole consideration.** (Here comply with requirements of ORS 93.030)

Page 1 of 2



After recording return to: Dayton Properties, LLC 2121 Front Street Salem, OR 97301

Until a change is requested all tax statements shall be sent to the following address: Dayton Properties, LLC 2121 Front Street Salem, OR 97301

File No.: 1031-3244429 (MWG) Date: May 17, 2019 THIS SPACE RESERVED FOR RECORDER'S USE


#### STATUTORY WARRANTY DEED

**Cheryle E. Klass Gendusa**, Grantor, conveys and warrants to **Dayton Properties, LLC**, Grantee, the following described real property free of liens and encumbrances, except as specifically set forth herein:

**LEGAL DESCRIPTION:** Real property in the County of Yamhill, State of Oregon, described as follows:

### Lot 246 and the Northeast One-Third of Lot 247 (20 feet wide on Alder and 120 feet deep to alley), ORIGINAL TOWN OF DAYTON, in Yamhill County, Oregon.

#### Subject to:

Covenants, conditions, restrictions and/or easements, if any, affecting title, which may appear in the public record, including those shown on any recorded plat or survey.

The true consideration for this conveyance is **\$zero. However, the actual consideration consists of other value given or promised which is the whole consideration.** (Here comply with requirements of ORS 93.030)

APN: 119605

Statutory Warranty Deed - continued File No.: 1031-3244429 (MWG)

BEFORE SIGNING OR ACCEPTING THIS INSTRUMENT, THE PERSON TRANSFERRING FEE TITLE SHOULD INQUIRE ABOUT THE PERSON'S RIGHTS, IF ANY, UNDER ORS 195.300, 195.301 AND 195.305 TO 195.336 AND SECTIONS 5 TO 11, CHAPTER 424, OREGON LAWS 2007, SECTIONS 2 TO 9 AND 17, CHAPTER 855, OREGON LAWS 2009, AND SECTIONS 2 TO 7, CHAPTER 8, OREGON LAWS 2010. THIS INSTRUMENT DOES NOT ALLOW USE OF THE PROPERTY DESCRIBED IN THIS INSTRUMENT IN VIOLATION OF APPLICABLE LAND USE LAWS AND REGULATIONS. BEFORE SIGNING OR ACCEPTING THIS INSTRUMENT, THE PERSON ACQUIRING FEE TITLE TO THE PROPERTY SHOULD CHECK WITH THE APPROPRIATE CITY OR COUNTY PLANNING DEPARTMENT TO VERIFY THAT THE UNIT OF LAND BEING TRANSFERRED IS A LAWFULLY ESTABLISHED LOT OR PARCEL, AS DEFINED IN ORS 92.010 OR 215.010, TO VERIFY THE APPROVED USES OF THE LOT OR PARCEL, TO DETERMINE ANY LIMITS ON LAWSUITS AGAINST FARMING OR FOREST PRACTICES, AS DEFINED IN ORS 30.930, AND TO INQUIRE ABOUT THE RIGHTS OF NEIGHBORING PROPERTY OWNERS, IF ANY, UNDER ORS 195.300, 195.301 AND 195.305 TO 195.336 AND SECTIONS 5 TO 11, CHAPTER 424, OREGON LAWS 2007, SECTIONS 2 TO 9 AND 17, CHAPTER 855, OREGON LAWS 2009, AND SECTIONS 2 TO 7, CHAPTER 8, OREGON LAWS 2010.

Dated this 12 day of June , 20 / 9 .

Cheryle E. Klass Gendusa

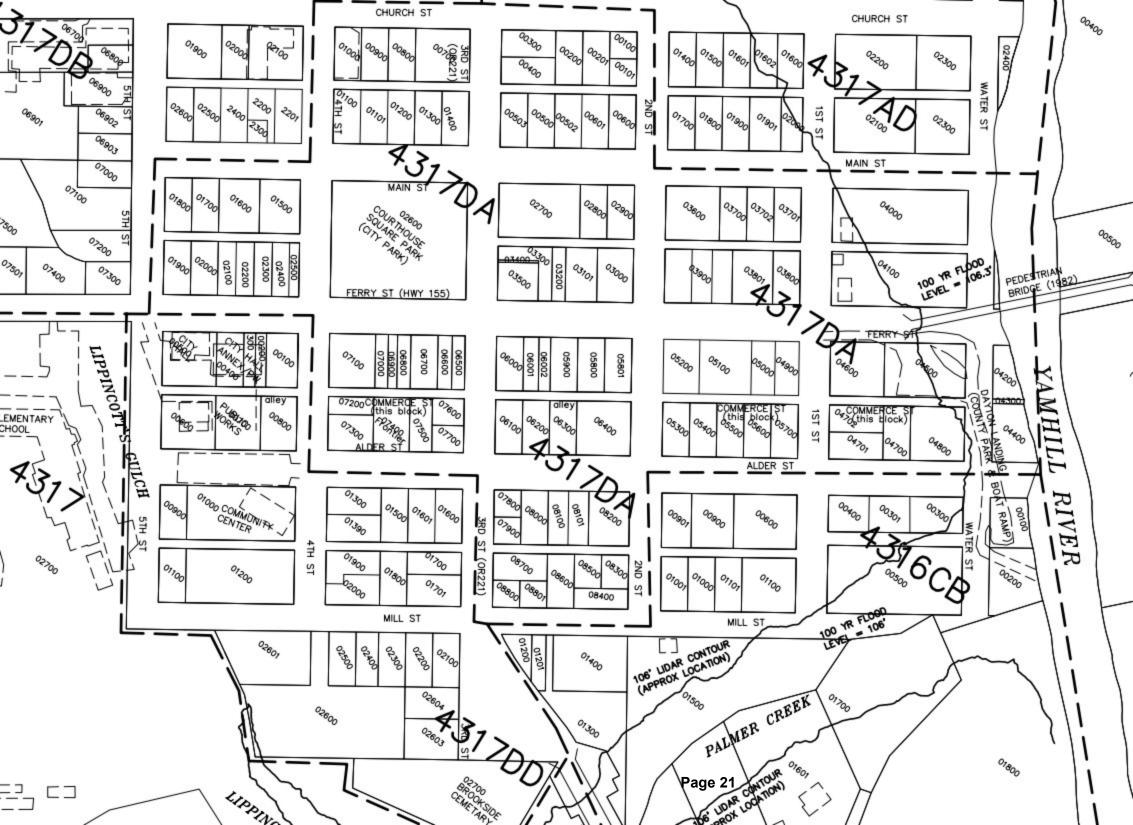
STATE OF Oregon County of Yamhill

)ss.

This instrument was acknowledged before me on this 12 day of Une, 2019 by Cheryle E. Klass Gendusa.

OFFICIAL STAMP MICHELLE WYANN GREGOR NOTARY PUBLIC-OREGON COMMISSION NO. 961746 MY COMMISSION EXPIRES APRIL 30, 2021

Notary Public for Oregon My commission expires:  $\Psi$ 



### 7.2.112.06 Demolition And Moving

- A. Planning Commission Approval. No person shall move or demolish, or cause to be moved or demolished, an historic resource on the National Register of Historic Places, a Designated Landmark in the Historical Property Overlay Zone or in an historic district, unless approved by the Planning Commission. A separate permit must be obtained from the Building Official to demolish or move the structure.
- B. Application Process. An application for moving or demolishing an historic resource on the National Register of Historic Places, a Designated Landmark in the Historical Property Overlay zone or in an historic district shall be filed on a form provided by the City. The following information shall be required in an application:
  - 1. The applicant's name and address and the applicant's signature;
  - 2. The owner's name and address, evidence of legal and recorded ownership of the subject property and the owner's signature;
  - 3. A written description of the proposed moving or demolition and an explanation of how the moving or demolition meets the approval criteria set forth in DMC 7.2.112.06, E;
  - 4. A site plan, drawn to scale, indicating the location of structures on the subject property, the dimensions of the structures and the distances from the structures to the property lines;
  - 5. Statements indicating the intended re-use of the subject property;
  - 6. Any other information deemed necessary by the City Manager to address the approval criteria.
- C. Historic Preservation Committee (HPC): After the application is deemed complete, the Historic Preservation Committee shall review the application at a regularly scheduled meeting or at a special meeting. The Historic Preservation Committee shall provide to the Planning Commission a written recommendation based on the approval criteria. The Historic Preservation Committee serves in an advisory capacity.
- D. Review Process. Upon receipt of a completed application, the City Manager shall schedule the application to be considered at a Planning

Commission meeting. The Planning Commission shall hold a Type II public hearing pursuant to DMC 7.3.2 (Administrative Procedures). The Planning Commission shall consider the Historic Preservation Committee's recommendation.

- E. Approval Criteria. To approve the application to move or demolish a Designated Landmark, the Planning Commission must find one of the following criteria are met:
  - 1. No prudent and feasible alternative exists; or
  - 2. The Designated Landmark is deteriorated beyond repair; or
  - 3. The value to the community of the proposed use of the property outweighs the historical or architectural value of retaining the Designated Landmark.
- F. Planning Commission Approval. The Planning Commission may approve, or approve with conditions, the application where the application materials show at least one approval criterion is met. If no appeal is filed, the decision is effective on the day following the last day of the appeal period.

A permit shall not be issued unless the applicant provides evidence of legal and recorded ownership of the subject property

- G. Planning Commission Denial. The Planning Commission may deny the application where the application materials do not show at least one approval criterion is met. If not appeal is filed, the decision is effective on the day following the last day of the appeal period.
- H. Planning Commission Continuance. The Planning Commission may continue the final action in accordance with DMC 7.2.112.06, K, below, and consistent with the State of Oregon 120-day rule for making a final decision on an application.
  - I. Appeals. A decision by the Planning Commission to approve, approve with conditions or deny the application to may be appealed to the City Council by an aggrieved party who appeared orally or in writing, in person or through an attorney at the Planning Commission hearing and presented or submitted testimony related to the application under consideration. The appeal shall comply with the requirements in DMC 7.3.2. (Administrative Procedures).

- J. Alternative Actions. At the time a demolition or moving application is filed the City Manager shall review alternatives to demolition or moving with the owner of the resource, including local, state and federal preservation programs.
- K. Additional Requirements. During a period of continuance, the Planning Commission may require the property owner to:
  - 1. List the resource for sale with a real estate agent for a period of time to allow for final decision within 120-days. The real estate agent shall advertise the resource in local and state newspapers of general circulation in the area for a minimum of 10 days and over a period of time that allows for a final decision within 120 days.
  - 2. Give public notice by posting the hearing notice on-site in addition to a "For Sale" sign which shall read: HISTORIC BUILDING TO BE MOVED OR DEMOLISHED FOR SALE. Lettering on the sign shall be at least one foot in height. The sign shall be provided by the City and be posted by the applicant in a prominent and conspicuous place within ten feet of a public street abutting the premises on which the resource is located. The applicant is responsible for ensuring the sign is posted continuously within the time frame specified in DMC 7.2.112.06, K, 1, above.
  - 3. Prepare and make available any information related to the history and sale of the property to all individuals, organizations, and agencies who inquire.
  - 4. Ensure that the owner has not rejected the highest bona fide offer for sale and removal of the resource.
- L. Press Notification. Prior to issuance of a demolition permit, the City Manager shall issue a press release to local or state newspapers of general circulation in the county. The press release shall include, but not limited to, a description of the significance of the resource, the reasons for the proposed Moving or demolition, and possible options for preserving the resource.
- M. Permit Conditions. As a condition for approval of a demolition permit, the Planning Commission may:

- 1. Require photographic documentation, preparation of architectural drawings, and other graphic data or history as it deems necessary to preserve an accurate record of the resource. The historical documentation materials shall be the property of the City or other party determined appropriate by the Planning Commission.
- 2. Require that specific artifacts, materials, or equipment be protected and saved. The owner may keep all such materials or donate or sell them to the City or other party determined appropriate by the Planning Commission. The applicant shall be provided with a list of persons capable of salvaging the resource.
- N. Dangerous Building. DMC 7.2.112 shall not be construed to make it unlawful for any person, without prior approval of the Planning Commission, to comply with an order by the City Council to remove or demolish any Designated Landmark determined by the City Council to be dangerous to life, health, or property.

HISTORY Amended by Ord. <u>645</u> on 2/12/2020 This Page Intentionally Left Blank

## **EXHIBIT B**

#### Dayton Historic Preservation Committee 508 4<sup>th</sup> St – HIST2023-03 – Committee Recommendation

On September 13, 2023, the Historic Preservation Committee met to consider HIST2023-03, a request by Twin Towers LLC to demolish the building located at 508 4th St in Dayton.

A quorum of committee members was present to make the recommendation including Chairperson Judy Gerrard, Kim Courtin, Dave Hargett, and Wayne Herring. Vice Chairperson Kelly Haverkate, the applicant's representative for this action, was present for the meeting to answer any questions that the Committee might have but recused herself from the vote on the application.

The Committee reviewed the application materials including explanations of the condition of the property and photographs of the inside and outside of the building. They then consulted letter "F" of section 7.2.112.05 (Demolition and Moving) of the Dayton Municipal Code to guide their recommendation. The criteria for approving the application under this section are:

- 1. No prudent feasible alternative exists; or
- 2. The Designated Landmark is deteriorated beyond repair; or
- 3. The value to the community of the proposed use of the property outweighs the historical or architectural value of retaining the Designated Landmark.

The Committee members agreed that restoring the structure at this point would create little more than a replica of the original structure since most of the original material is no longer on site, that the structure, particularly the foundation, has deteriorated so significantly that it might not be possible to move or repair it, and that the structure as it stands now is a safety hazard.

For these reasons, the Historic Preservation Committee recommends that the Planning Commission approve application HIST2023-03.

Respectfully submitted:

Cyndi Park Historic Preservation Committee Coordinator City of Dayton



cityofdayton@daytonoregon.gov 🖄

416 Ferry Street / PO Box 339, Dayton, Oregon 97114 🛛 🕈

503-864-2221 🔌

www.DaytonOregon.gov 🍥

This Page Intentionally Left Blank

4

(HIBIT C	
DAYTON HISTORIC R	ESOURCE INVENTORY
ASSESSOR MAP NUMBER:	TAX LOT NUMBER: 800
	LOT: <u>246 and Part of</u> BLOCK: <u>NA</u> 247 t
	yton, OR
	Contributing: 1
ARCHITECT/BUILDER:linknown	
STYLE OF ARCHITECTURE: Classic Revival	(Vernacular ) YEAR BUILT: c. 1850
HISTORIC NAME: Dayton Common School	HISTORIC USE: Schoolhouse
CURRENT NAME: Genduza Residence	CURRENT USE: <u>Residence</u>
CONDITION: Good-Fair	ALTERATIONS:Moderate
PHOTOGRAPH ROLL-FRAME: _3-25	
RESOURCE NUMBER: 30	RECORDER: Demuth & DATE: 10-4-84 Rees
SITE DESCRIPTION:	THEME: Exploration & Settlement

The former Dayton Common School is on the northwest side of Fourth Street, near the corner of Fourth and Alder Streets. It is in a residential area which is imediately adjacent to commercial properties to the west. The Dayton Elementary School is to the south of the former Common School, across Lippincott's Gulch.

Less than one acre.


10/494140/5007120

#### ARCHITECTURAL DESCRIPTION:

The Dayton Common School is a one story building and rectangular in plan. It has a stucco covered brick foundation, and is sided with clapboards. It has a gable roof with boxed eaves and wide eaveboards. The original windows, extant on the side facades of the building, are six over six double hung sash. The modified windows in the front of the house are large, single, fixed panes. The front porch, which has been altered, has a gable roof, square, solid posts and a simple railing. A rear addition to the building appears to be original or very early. A later small shed extension projects from the rear of the addition. The old school measures 20' X 46', excluding the additions.

(/AssetDetail/4bd27407-d6e0-423e-82ad-2949f1470ece) DOWNLOAD THIS PDF (/GetAsset/4bd27407-d6e0-423e-82ad-2949f1470ece)

3



ASSET METADATA

Title:
Dayton Common School
National Register Information System ID:
87000338
Multiple Listing:
Dayton MRA
Applicable Criteria:
EVENT
Architectural Styles:
CLASSICAL REVIVAL OTHER
Architects:
Unknown
Areas Of Significance:
EXPLORATION/SETTLEMENT
Periods Of Significance:
1850-1874
Significant Years:
1850
Resource Type:
BUILDING
Related Collections:
National Register of Historic Places Collection
Resource Format:
pdf
File Size (bytes):
87845
Date Published:
3/16/1987
Parks:
National Register of Historic Places
Locations:
State: Oregon County: Yamhill County Dayton ; 504 Fourth St.
Rating:
Categories:
Historic
Asset ID:
Page 31

4bd27407-d6e0-423e-82ad-2949f1470ece


#### **Related Portals:**

National Register of Historic Places (/NRHP)

HIDE METADATA

Copyright

NATIONAL REGISTER DIGITAL ASSETS



(/AssetDetail/f8fbde45-6edc-44b6-9f2a-d3818a33e12d) DOWNLOAD THIS PDF (/GetAsset/f8fbde45-6edc-44b6-9f2a-d3818a33e12d)

### DAYTON HISTORIC RESOURCE INVENTORY

ASSESSOR MAP NUMBER:	4-3-17. DD	TAX LOT NUMBER:	800
PLAT NAME:	fown of Dayton	LOT: <u>246 and Part</u> 247	of BLOCK: NA
PROPERTY ADDRESS:	504 Fourth Street		
CURRENT OWNER:	Sam Genduza		· · · · · · · · · · · · · · · · · · ·
	P.O. Box 432, Dayton,	OR	
ORIGINAL OWNER:	Unknown		Contributing: 1
ARCHITECT/BUILDER:	linknown		
STYLE OF ARCHITECTURE:	Classic Revival (Vern	acular )	YEAR BUILT: 1850
HISTORIC NAME: Dayton	Common School	HISTORIC USE:	Schoolhouse
CURRENT NAME: Genduza	Residence	CURRENT USE:	Residence
CONDITION:	Good-Fair	ALTERATIONS:	Moderate
PHOTOGRAPH ROLL-FRAM	E: _3-25	INTERVIEWEE:	
RESOURCE NUMBER:	30		& DATE:10-4-84
SITE DESCRIPTION:		Rees THEME: Exploratio	n & Settlement

The former Dayton Common School is on the northwest side of Fourth Street, near the corner of Fourth and Alder Streets. It is in a residential area which is imediately adjacent to commercial properties to the west. The Dayton Elementary School is to the south of the former Common School, across Lippincott's Gulch.

Less than one acre.

10/494140/5007120

#### ARCHITECTURAL DESCRIPTION:

The Dayton Common School is a one story building and rectangular in plan. It has a stucco covered brick foundation, and is sided with clapboards. It has a gable roof with boxed eaves and wide eaveboards. The original windows, extant on the side facades of the building, are six over six double hung sash. The modified windows in the front of the house are large, single, fixed panes. The front porch, which has been altered, has a gable roof, square, solid posts and a simple railing. A rear addition to the building appears to be original or very early. A later small shed extension projects from the rear of the addition. The old school measures 20' X 46', excluding the additions.

(/AssetDetail/4bd27407-d6e0-423e-82ad-2949f1470ece/) DOWNLOAD THIS PDF (/GetAsset/4bd27407-d6e0-423e-82ad-2949f1470ece/) HIDE NATIONAL REGISTER ASSETS Copyright

ASSET METADATA

Title:		
Dayton Common School		
National Register Information System ID:		
87000338		
Multiple Listing:		
Dayton MRA		
Applicable Criteria:		
EVENT		
Architectural Styles:		
CLASSICAL REVIVAL OTHER		
Architects:		
Unknown		
Areas Of Significance:		
EXPLORATION/SETTLEMENT		
Periods Of Significance:		
1850-1874		
Significant Years:		
1850		
Resource Type:		
BUILDING		
Related Collections:		
National Register of Historic Places Collection		
Resource Format:		
pdf		
File Size (bytes):		
209151		
Date Published:		
3/16/1987		
Parks:		
National Register of Historic Places		
Locations:		
State: Oregon County: Yamhill County Dayton ; 504 Fourth St.		
Rating:		
Categories:		
Historic		
Asset ID:	<b>D</b> 07	
1	Page 35	

f8fbde45-6edc-44b6-9f2a-d3818a33e12d

#### **Related Portals:**

National Register of Historic Places (/NRHP)

HIDE METADATA

Copyright

ACCESSIBILITY (//www.nps.gov/aboutus/accessibility.htm) PRIVACY POLICY (//www.nps.gov/aboutus/privacy.htm) FOIA (//www.nps.gov/aboutus/foia/index.htm ) NOTICES (//www.nps.gov/aboutus/notices.htm) DISCLAIMER (//www.nps.gov/aboutus/disclaimer.htm)

FAQ (//www.nps.gov/aboutus/faqs.htm) NO FEAR ACT (//www.doi.gov/pmb/eeo/no-fear-act) CONTACT US (//www.nps.gov/aboutus/contactus.htm) USA.GOV (//www.usa.gov) National Park Several (//www.nps.gov) U.S. Department (//www.doi.gov)

**f** FACEBOOK (//www.facebook.com/nationalparkservice)

YOUTUBE (//www.youtube.com/nationalparkservice)

- FLICKR (//www.flickr.com/photos/nationalparkservice)
- ITUNES (//itunes.apple.com/WebObjects/MZStore.woa/wa/viewArtistLegacy?cc=us&id=216751324)